
HOW MADHYA PRADESH POLICE IS REVOLUTIONIZING TRAFFIC MANAGEMENT



USING GOOGLE MAP REAL-TIME TRAFFIC TRACKING SYSTEM FOR EFFECTIVE TRAFFIC MANAGEMENT

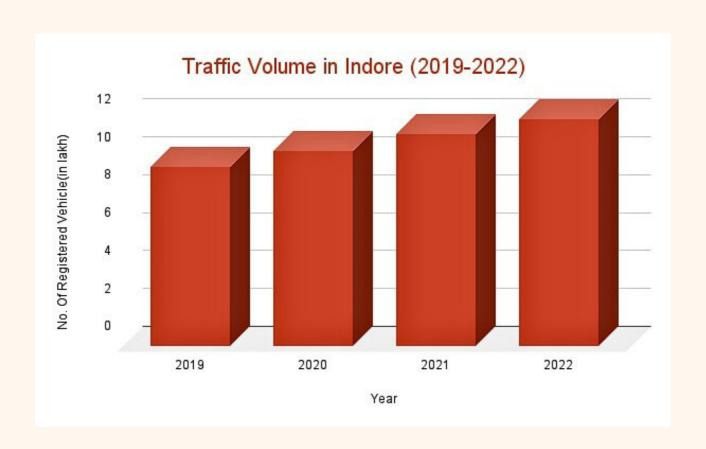


STATISTICS:

Traffic congestion is a serious concern in Indore, with thousands of vehicles plying the roads every day. According to recent data, the city has witnessed a significant increase in traffic volume in the past few years.



In 2022, there were **over 12 lahk (1.2 million)** registered vehicles in Indore, and the number is expected to **rise in the coming years**. With such a large number of vehicles on the roads, traffic jams, and delays have become a major challenge for the city.



As seen from the table above, the number of registered vehicles in Indore has been steadily increasing over the years, indicating a growing need for effective traffic management strategies.

66

AN INITIATIVE BY MADHYA PRADESH POLICE:





In response to the increasing traffic congestion in Indore, the Madhya Pradesh Police took proactive measures to address the issue and ensure smooth traffic flow. Under the leadership of Mr. Manish Kumar Agrawal, Deputy Commissioner of Police (Traffic Management), Indore, the Traffic Management Police initiated the use of a Google Map real-time traffic tracking system to monitor and manage traffic in the city.

The Google Map traffic tracking system provides real-time information about traffic conditions on various roads in Indore, allowing the Traffic Management Police to identify areas with high traffic congestion and take appropriate actions to resolve the issue. The system also enables the Quick Response Team (QRT) to reach the spot immediately before traffic congestion occurs, ensuring smooth traffic flow.




Since the implementation of the Google Map traffic tracking system, there has been a significant improvement in traffic management in Indore. The system has helped the Traffic Management Police to proactively manage traffic and prevent traffic jams, resulting in smoother traffic flow and reduced delays for commuters.

BENEFITS OF THE INITIATIVE

The initiative by the Madhya Pradesh Police to use Google Map real-time traffic tracking system has brought several benefits to the city of Indore, including:

Improved Traffic Management:

The real-time traffic tracking system has enabled the Traffic Management Police to effectively manage traffic by identifying areas with high congestion and taking quick actions to resolve the issue. This has resulted in smoother traffic flow and reduced delays for commuters, ensuring a more pleasant driving experience in the city.



INTRODUCTION:

Traffic congestion is a common problem in cities around the world, causing delays, frustration, and increased risks of accidents. In Indore, one of the largest cities in Madhya Pradesh, India, the local police have taken proactive steps to address this issue and ensure smooth, safe, and happy traffic for its citizens.

Under the leadership of Mr. Manish Kumar Agrawal, Deputy Commissioner of Police (Traffic Management), Indore, the Indore Traffic Management Police have initiated using Google Maps's real-time traffic tracking system to manage traffic in the area effectively. This innovative approach has yielded positive results and has become a model for traffic management in Madhya Pradesh.

Enhanced Safety:

Traffic congestion can increase the risks of accidents, as frustrated drivers may resort to rash driving or violate traffic rules. By proactively managing traffic and preventing congestion, the initiative has contributed to improved road safety in Indore, reducing the number of accidents and ensuring the well-being of road users.

Time and Fuel Savings:

Traffic congestion can lead to increased fuel consumption and wasted time for commuters